

Cwm Carn Forest PRoW

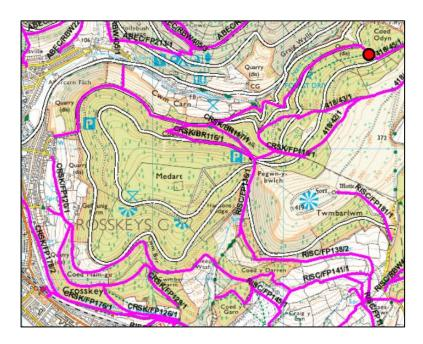
Route Modification Proposals October 2021

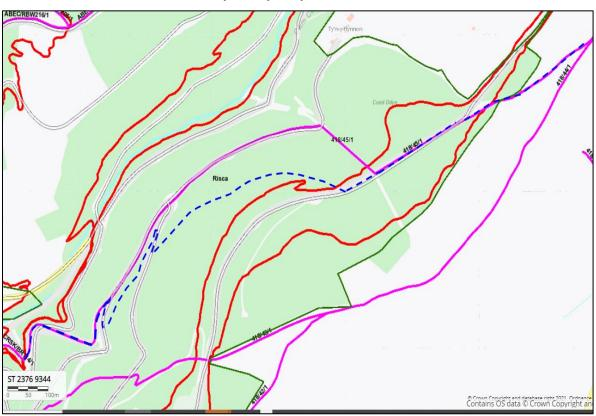


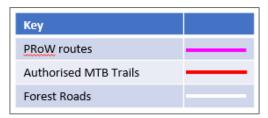
Modification Proposals CRSK FP 418/45/1

Submit application to modify Definitive Map so that map reflects established route on ground (blue dashed line), providing a route that is largely away from the forest drive.

Location Map



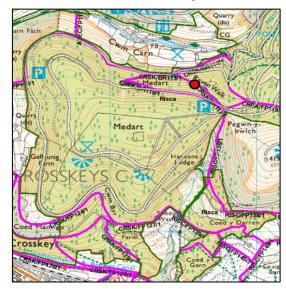


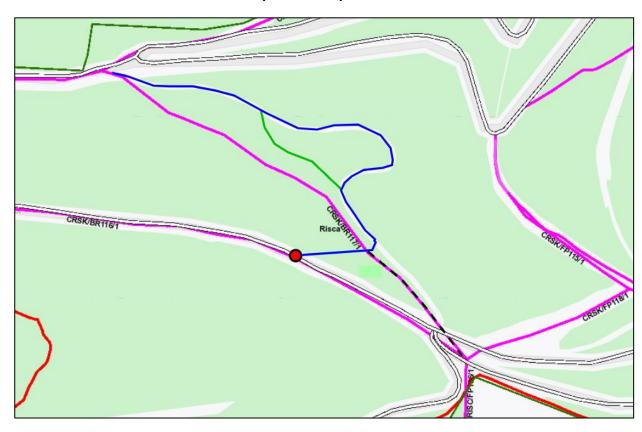


Modification Proposals CRSK BR117/1

- 1. Submit application to modify Definitive Map to reflect established route on ground including creating a new entrance location (red dot)achieving a shallower, safer descent from the Meddart. Blue line shows proposed modified bridleway route.
- 2. Remove existing steep, narrow entrance section (dashed line).
- 3. Remove unauthorised trail section (green line)

Location Map

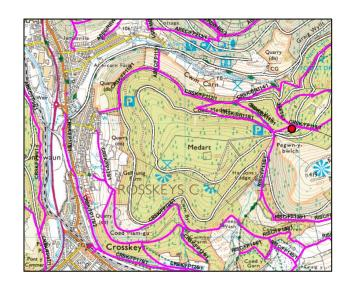




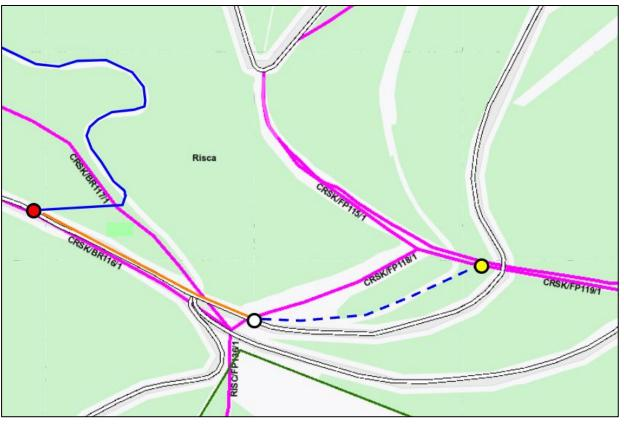
Key	
PRoW routes	
Authorised MTB Trails	
Forest Roads	

- 1. Submit application to modify Definitive Map so that map reflects route on the ground (blue dashed line.)
- 2. Alter angle of path as it joins FP119/1 so that a shallower, safer approach is achieved to/from forest drive (yellow dot)
- 3. Create permissive path (orange line) to link up CRSK FP118/1 (white dot) with proposed new entrance of CRSK BR117/1 (red dot) providing a traffic-free, pedestrian route adjacent to the forest drive.

Location Map



Modification Proposals: CRSK/ FP118/1

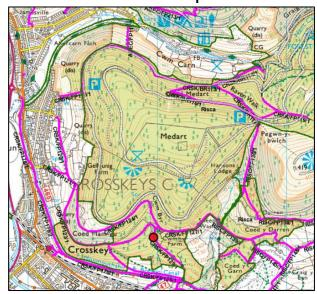


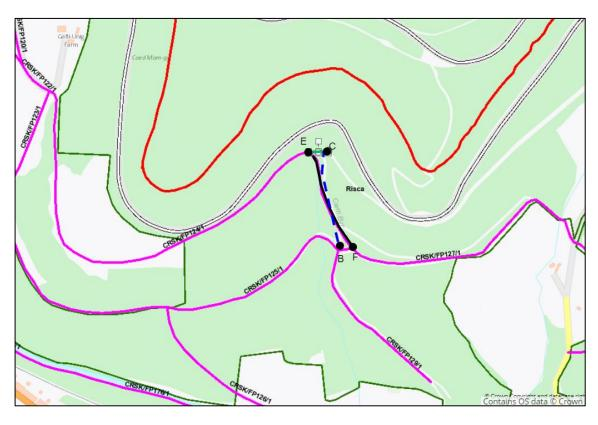
Кеу	
PRoW routes	
Authorised MTB Trails	
Forest Roads	

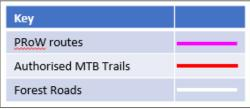
Modification Proposals CRSK FP 129/1 and CRSK FP 124/1 (relates to slide 6)

- 1. Create new bridleway B-C (dashed line)
- 2. Divert CRSK FP124/1 E-F (black line) to E-C (green line) but Bridleway will be needed to be created first.

Location Map





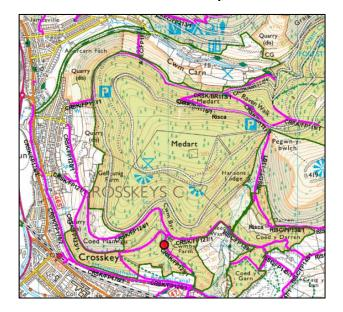


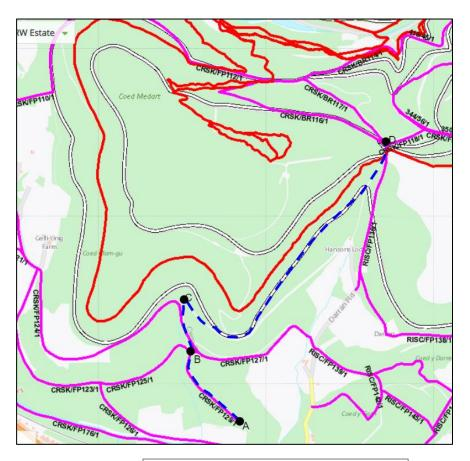
Modification Proposals CRSK FP 129/1

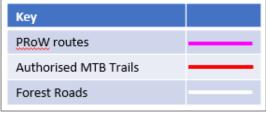
Map of Proposals

- 1. Upgrade CRSK FP129/1 to a bridleway (A-B)
- 2. Create new bridleway B-C-D joining up with BR117 at top end by D
- 3. Establish designation of route linking green meadow bridge with bottom end of CRSK FP 129/1

Location Map



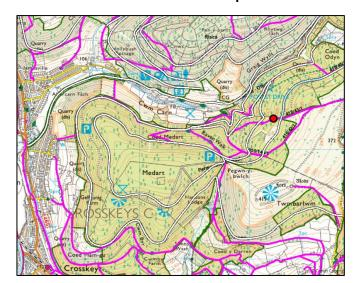




Modification Proposals RBW 418/43/1

- 1. Reinstate Restricted Byway so that the definitive route is reflected on the ground.
- Submit application to modify upper part of byway so that it follows established track on the ground (blue dashed line)

Location Map





Кеу	
PRoW routes	
Authorised MTB Trails	
Forest Roads	

Modification Proposals CRSK FP 119/1

Apply for modification to alter angle of route at top end of footpath (blue dashed line) to achieve a shallower and safer approach to/from forest road, improving line of sight for walkers and road users.

Location Map





Modification Proposals CRSK/ FP126/1

Map of Proposals

Submit application to modify Definitive Map so that map reflects route on the ground (blue dashed line)

Location Map

